

The 5th CSIR CONFERENCE IDEAS THAT WORK 8-9 October 2015 | CSIR ICC

Creating Safer Coastal and Port Infrastructure with **Innovative Physical and Numerical Modelling**

Kishan Tulsi











· Physical and Numerical modelling

- Breakwater Monitoring
 - Armour track
- Vessel manoeuvring simulations for safe port design and operations
 - Simflex software bringing vessels in and out of ports (Force Technology)
 - Dmax Maximum underkeel clearance of vessels
 - Keoship software
 - Keofloat software
 - Wavescat
 - Passcat
 - Quaysim
 - Harbour watch

Physical modelling

Numerical modelling

· Wave current and environmental monitoring

- IPOSS Integrated Port Operations Support System
- Virtual Buoy





Armour Track

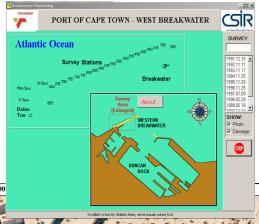
The 5th CSIR CONFERENCE IDEAS THAT WORK

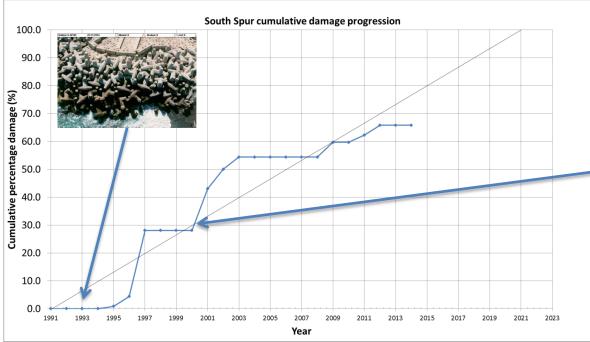


















Armour Track








Armour Track













Armour track using 3D data points




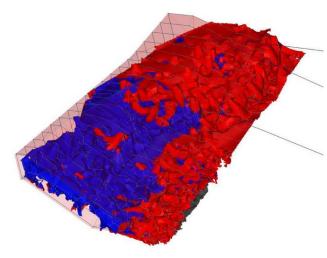














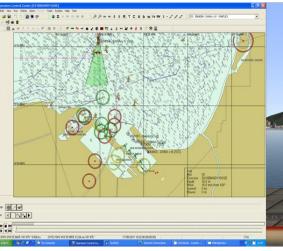




Ship manoeuvring simulations:













Ship Manoeuvring simulations

The 5th CSIR CONFERENCE IDEAS THAT WORK

8-9 October 2015 | CSIR ICC

Port of Ngqura simflex simulator bridge View



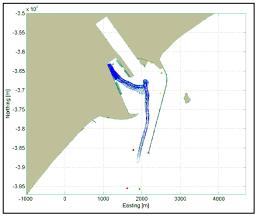






identifying solutions and alternatives to difficult manoeuvres

Designing of ports and training of pilots











Long waves and moored vessels


The 5th CSIR
CONFERENCE
IDEAS THAT WORK
8-9 October 2015 | CSIR ICC

Ship motion monitoring of multiple ships at berth to optimize port layouts and mooring configurations

 Assess wave induced motions of freerunning ships using our fleet of model ships and in-house software










Measuring long waves: Keofloat and Keoship systems







Keofloats used to measure very small waves

Keoship camera system viewing a vessel docked along a jetty







Numerical models for ship motion: WAVESCAT, PASSCAT & QUAYSIM

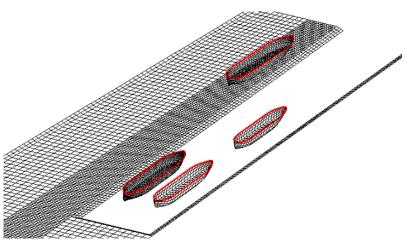


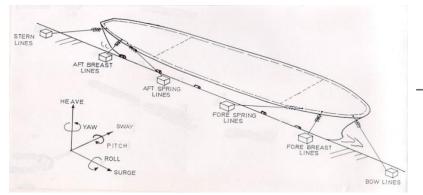
WAVESCAT

- Computes wave and hydrodynamic forces
- Boundary-integral equation model (BIEM)

PASSCAT

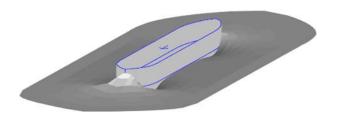
Computes forces due to passing ship






QUAYSIM

- Time domain ship motion simulation model
- Computes ship motions and mooring forces due to waves, current and wind



QUAYSIM model setup with mooring lines and fenders

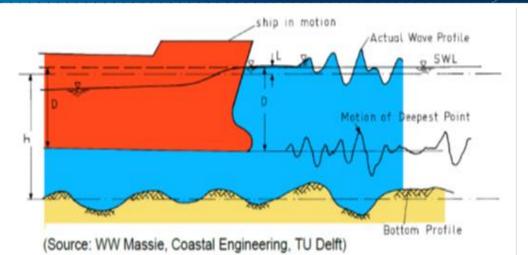


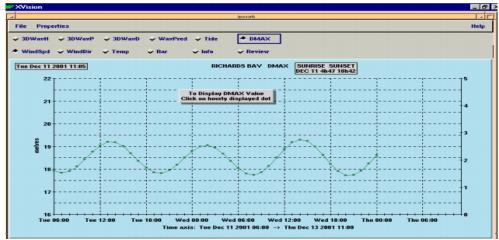
our future through science



Calculating the maximum allowable safe draught: DMAX







Typical images generated by the DMAX model









Harbour Watch

The 5th CSIR CONFERENCE IDEAS THAT WORK







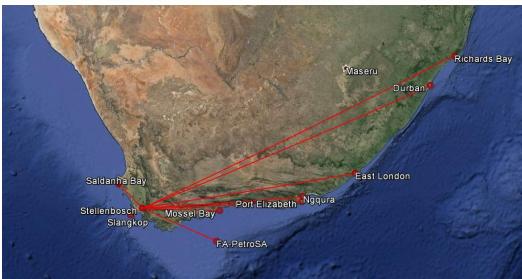




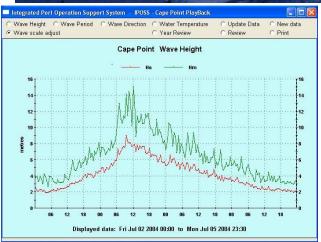


Monitoring Nearshore Conditions: IPOSS and Virtual Buoy









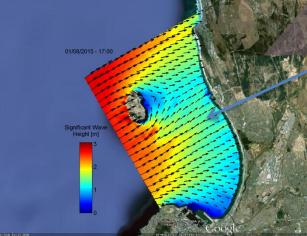


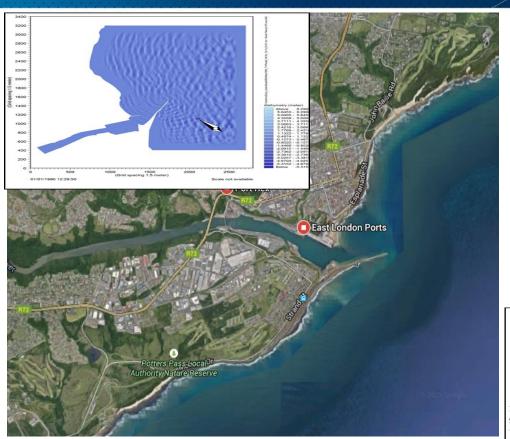
Image of virtual buoy for Table bay



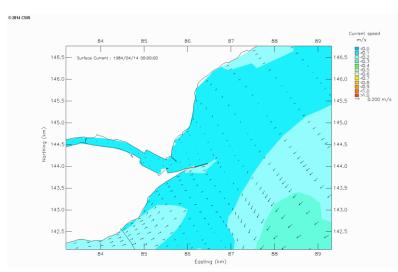


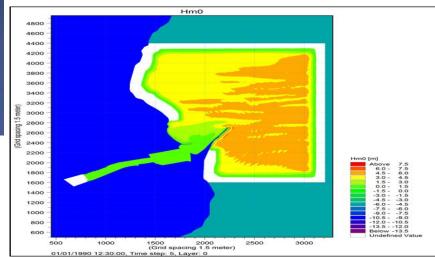
Numerical Modelling Mike 21 Boussinesq wave and flow





Port of East London Mike 21 BW Model Outputs

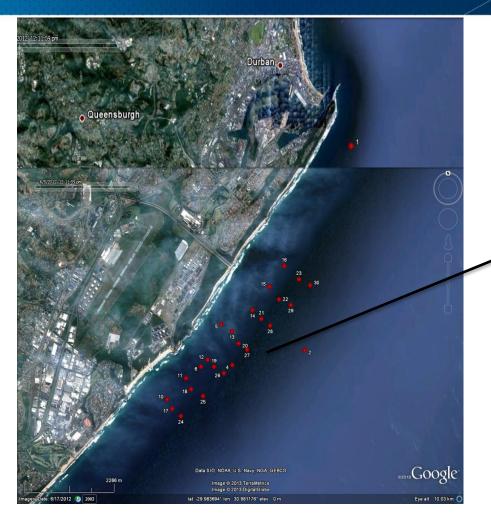




Numerical Modelling Delft 3D-SWAN



Ideas that work



CELEBRATING **Swan Long**

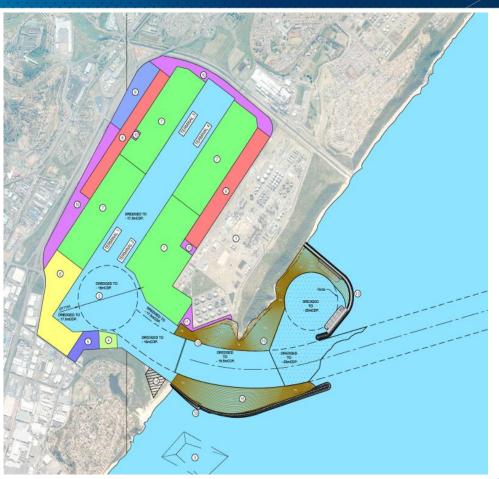
our future through science

Waves Output

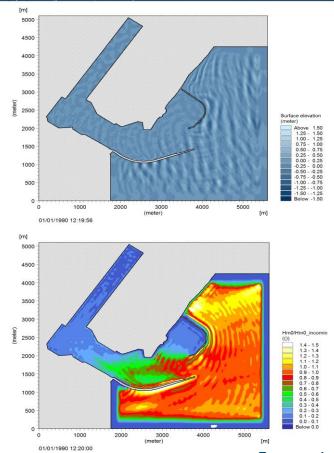
Proposed Durban Dig Out Port Long Waves Studies

Numerical Modelling Mike 21 Boussinesq Wave (BW)





Durban DigOut Port Layout




Mike 21 BW Model Outputs













Thank you











